

WEATHER FORECAST FOR BN 29 AUG TO 01 SEP- 2022



WEATHER FORECAST – DHAKA 29.08.2022

Hourly	2 PM	4 PM	8 PM	11 PM 30°C/25°C 6 km/h SW	
Temp. / Dew Point	34°C/ 24°C	34°C/ 24°C	30°C/ 25°C		
Wind	8 km/h SSW	8 km/h SSW	7 km/h SSW		
Humidity	57%	59%	71%	76%	
Chance of Precip	4%	4%	8%	14% 83%	
Cloud Cover	61%	71%	72%		
Conditions	Mostly Cloudy	Mostly Cloudy Mostly Cloudy Mostly Clou			
Sunrise / Sunset	0538 / 1820	AAS	5 4 4		

Conditions

Pressure: 1009 hpa Visibility: 4.02 km

Ref: https://www.wunderground.com/weather/bd/dhaka



WEATHER FORECAST – CHATTOGRAM 29.08.2022

Hourly	2 PM	4 PM	8 PM	11 PM 28°C/ 26°C	
Temp. / Dew Point	31°C/ 26°C	31°C/ 26°C	29°C/ 26°C		
Wind	8 km/ <mark>h W</mark>	8 km/h W	4 km/h WSW	1 km/h W	
Humidity	73%	75%	86%	89%	
Chance of Precip.	3%	5%	7%	8%	
Cloud Cover	50%	49%	42%	67%	
Conditions	Partly Cloudy	Partly Cloudy	Partly Cloudy	Mostly Cloudy	
Sunrise/ Sunset	0534 / 1813	DO GO		(0) (0	

Conditions

Pressure: 1009 hpa Visibility: 8.35 Km

Ref: https://www.wunderground.com/weather/bd/chittagong



WEATHER FORECAST – KHULNA 29.08.2022

Hourly	2 PM	4 PM	8 PM	11 PM 28°C/ 26°C	
Temp. / Dew Point	33°C/ 25°C	32°C/26°C	30°C/ 26°C		
Wind	9 km <mark>/h SSW</mark>	9 km/h SSW	8 km/h S	5 km/h SSW	
Humidity	65%	68%	79%	85%	
Chance of Precip.	41%	9%	17%	14%	
Cloud Cover	72%	78%	59%	57%	
Conditions	Partly Cloudy	Partly Cloudy	Partly Cloudy	Partly Cloudy	
Sunrise/ Sunset	0543 / 1822	MARK	3		

Conditions

Pressure: 1009 hpa Visibility: 9.66 Km

Ref: https://www.wunderground.com/weather/bd/khulna



GENERAL WEATHER FORECAST – DHAKA

Description	30 Aug 2022	31 Aug 2022	01 Sep 2022		
Temperature (C)	35°C/27°C	34°C/27°C	34 ° C / 27 ° C		
Summary	Partly Cloudy	Partly Cloudy	Partly Cloudy		
Sun Rise/Set	5h39m06s/18h19m06s	5h39m24s/18h18m12s	5h39m48s/18h17m06s		
Day Length	12h40m00s	12h38m48s	12h37m18s 9:56 AM / 9:27 PM Waxing Crescent, 29% 04:50, 19:06 05:17, 18:39		
Moon Rise/ Set	8:04 AM / 8:16 PM	8:59 AM / 8:50 PM			
Moon Phase/ illu	Waxing Crescent, 12%	Waxing Crescent, 20%			
Nautical Twilight	04:49, 19:08	04:49, 19:07			
Civil Twilight	05:16, 18:41	05:16, 18:40			
Humidity	D: 65% N: 76%	D: 66% N: 78%	D: 68% N: 79%		
Barometer (mb)	1008	1007	1007		
Visibility	Hazy	Hazy	Hazy		
Precip Chance	14%	24%	50%		
Wind (km/hr)	9 Km/h, WSW	12 Km/h, SW	12 Km/h, SW		

Ref: https://weather.com/weather/5day/I/BGXX0003:1:BG



GENERAL WEATHER FORECAST- CHATTOGRAM

Description	30 Aug 2022	31 Aug 2022	01 Sep 2022		
Temperature (C)	31°C/ 26°C	31°C/ 26°C	31°C/ 26°C		
Summary	Partly Cloudy	Partly Cloudy/ Light Rain	Partly Cloudy/ Light Rain		
Sun Rise/Set	5h34m30s/18h12m00s	5h34m54s/ 18h11m24s	5h35m06s/ 18h10m18s		
Day Length	1 <mark>2h37m30s</mark>	12h36m30s	12h35m12s		
Moon Rise/ Set	7:58 AM / 8:11 PM	8:52 AM / 8:46 PM	9:49 AM / 9:23 PM		
Moon Phase/ illu	Waxing Crescent, 12%	Waxing Crescent, 20%	Waxing Crescent, 29%		
Nautical Twilight	04:45, 19:01	04:45, 19:00	04:46, 18:59		
Civil Twilight	05:12, 18:34	05:12, 18:33	05:12, 18:32		
Humidity	D:78% N:88%	D:81% N:88%	D:80% N:88%		
Barometer (mb)	1009	1008	1008 Hazy		
Visibility	Hazy	Hazy			
Precip Chance	16%	43%	40%		
Wind (km/hr)	10 Km/h, WNW	10 Km/h, SW	12 Km/h, SSW		

Ref: https://weather.com/weather/5day/I/BGXX0002:1:BG




GENERAL WEATHER FORECAST – KHULNA

Description	30 Aug 2022	31 Aug 2022	01 Sep 2022		
Temperature(C)	34°C/27°C	34 ° C / 27 ° C	33°C/27°C		
Summary	Partly Cloudy	Partly Cloudy	Partly Cloudy 5h43m54s/18h19m48s 12h35m54s 9:59 AM / 9:32 PM		
Sun Rise/Set	5h43m24s/18h21m36s	5h43m48s/18h20m54s			
Day Length	12h38m12s	12h37m06s			
Moon Rise/Set	8:07 AM / 8:20 PM	9:02 AM / 8:55 PM			
Moon Phase/ illu	Waxing Crescent, 12%	Waxing Crescent, 20%	Waxing Crescent, 29%		
Nautical Twilight	04:53, 19:10	04:54, 19:09	04:54, 19:08		
Civil Twilight	05:20, 18:44	05:21, 18:43	05:21, 18:42		
Humidity	D: 67 % N: 78%	D: 68 % N: 80%	D:73 % N:81%		
Barometer (mb)	1008	1008	1007		
Visibility	Hazy	Hazy	Hazy 72%		
Precip Chance	15%	37%			
Wind (km/hr)	10 Km/h, SW	13 Km/h, SW	14 Km/h, SSW		

Ref: https://weather.com/weather/5day/I/BGXX0005:1:BG



SATELLITE VIEW OF BAY OF BENGAL




29/08/2022, 11:00 UTC MATSAT-IR

Ref: http://satellite.imd.gov.in/insat.htm



SATELLITE VIEW OF BAY OF BENGAL



29/08/2022, 11:00 MATSAT-VIS

Ref: http://satellite.imd.gov.in/insat.htm



Fleet Forecast Sea Area C-90 (Valid for 12 Hrs Commencing 1000 UTC of 29.08.2022)

Part One		NO STORM WARNING.						
Part Two	TROUGH OF LOW LIES OVER NORTHWEST BAY. MONSOON IS FAIRLY ACTIVE DVER BANGLADESH AND WEAK TO MODERATE ELSEWHERE OVER NORTH BAY.							
	Weather	TEMPORARY RAIN/THUNDER SHOWERS OVER AREA C-90.						
Part hree	Wind	SOUTH/SOUTH-EASTERLY, 08-12 KTS. TEMPORARY GUSTING TO 22 KTS.						
	Visibility	03-05 KM, REDUCING TO 1500 M OR LESS IN RAIN/SHOWERS.						
	Outlook	FOR SUBSEQUENT 12 (TWELVE) HOURS: LITTLE CHANGE.						
	AT =29, 0000 UTC. MSL Pressure CHATTOGRAM =1009 HPA							



Inland River Port Warning

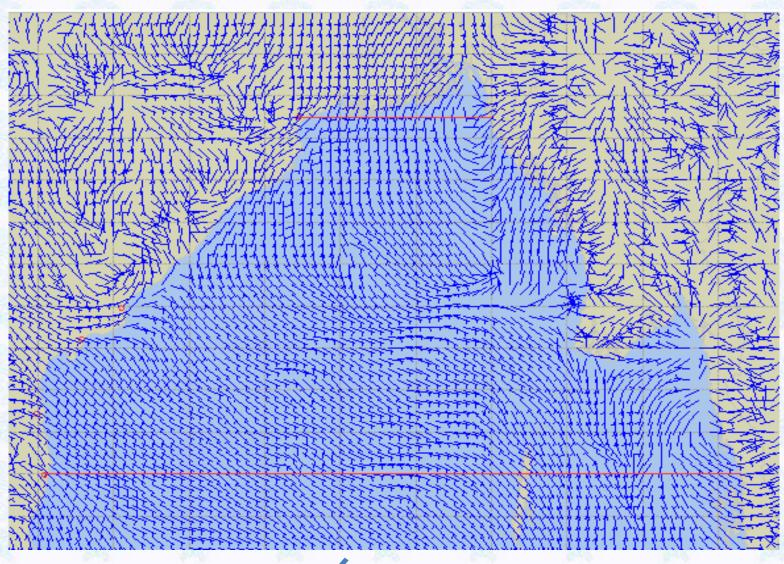
(VALID TILL 06 PM OF 29.08.2022)

RAIN/THUNDER SHOWERS ACCOMPANIED BY TEMPORARY S/SE'LY GUSTY/SQUALLY WIND SPEED 45-60 KPH IS LIKELY TO OCCUR OVER THE REGIONS OF RAJSHAHI, RANGPUR, BOGURA, DINAJPUR, PABNA, TANGAIL, MYMENSINGH, DHAKA, FARIDPUR, MADARIPUR, JASHORE, KUSHTIA, KHULNA, BARISHAL, PATUAKHALI, CUMILLA, NOAKHALI, CHATTOGRAM, COX'S BAZAR AND SYLHET WHEREIN RIVERPORTS SHALL HOIST CAUTIONARY SIGNAL NO. ONE (R) ONE.

Ref: http://www.bmd.gov.bd/?/home



Surface Wind Forecast- 30 August- 2022



Legend:








Surface Wind Forecast – 31 Aug to 01 Sep 2022



01 Sep 22 Thursday



Legend:



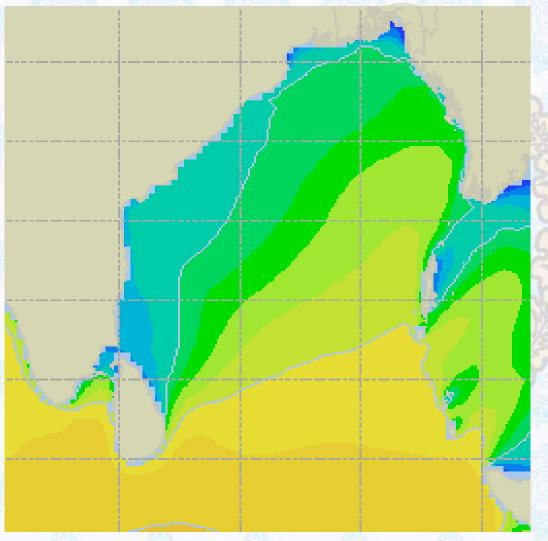




60 Knots



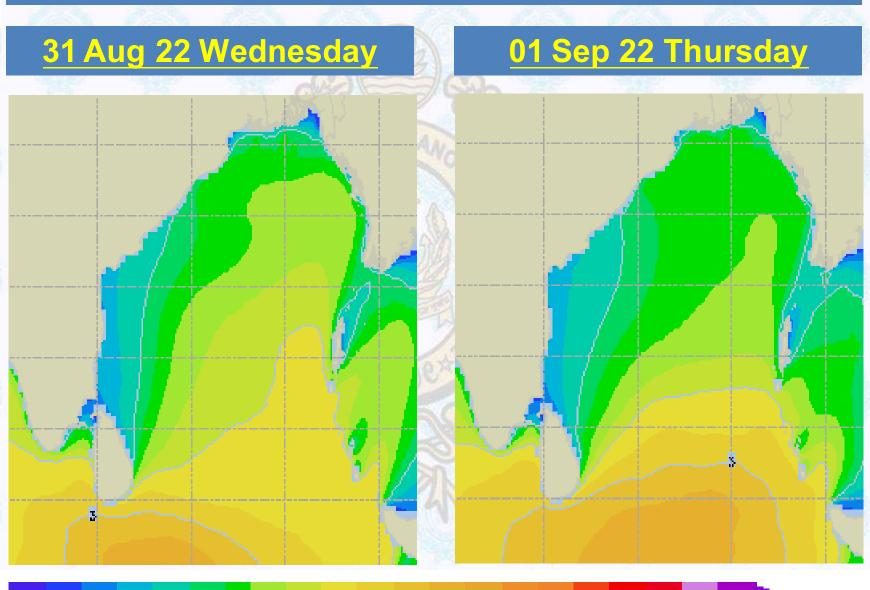
Sea State Forecast – 30 Aug - 2022



Sea State	Ht (m)				
0	0				
1	0-0.1				
2	0.1 - 0.5				
3	0.5 - 1.25				
4	1.25 - 2.5				
5	2.5 - 4.0				
6	4 - 6				
7	6 - 9				
8	9 - 14				
9	Over 14				



Sea State Forecast – 31 Aug to 01 Sep 2022

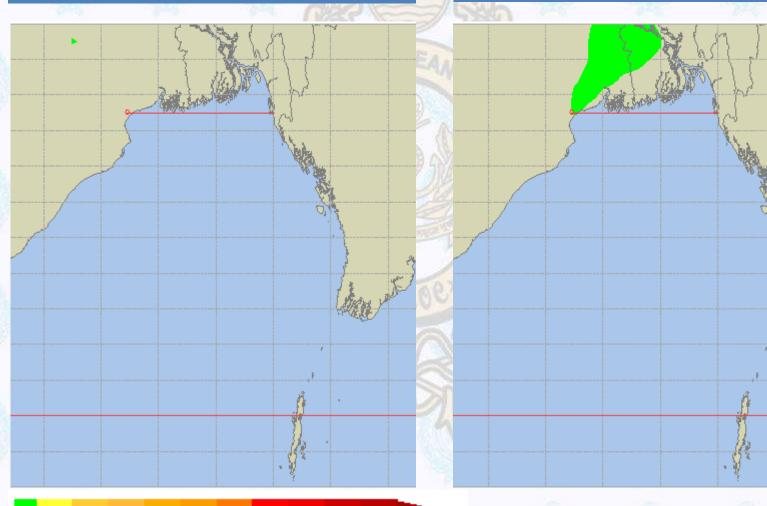




Peak Gusting Possibilities – 30 to 31 Aug 2022

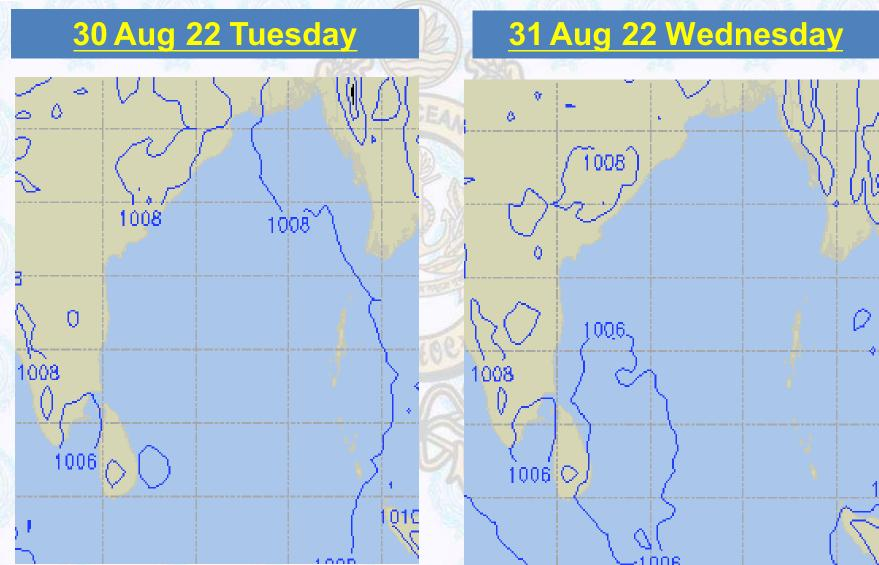


31 Aug 22 Wednesday



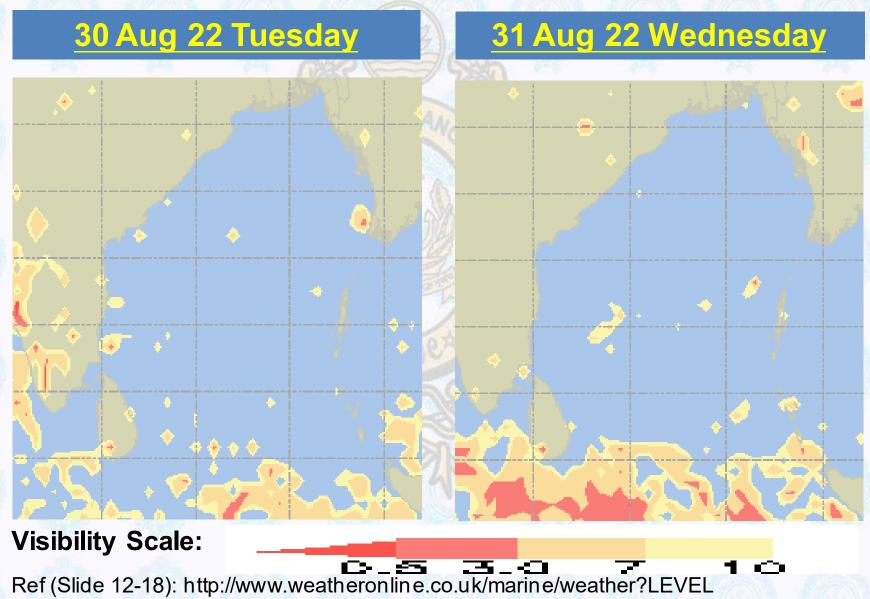


Surface Pressure forecast – 30 to 31 Aug 2022





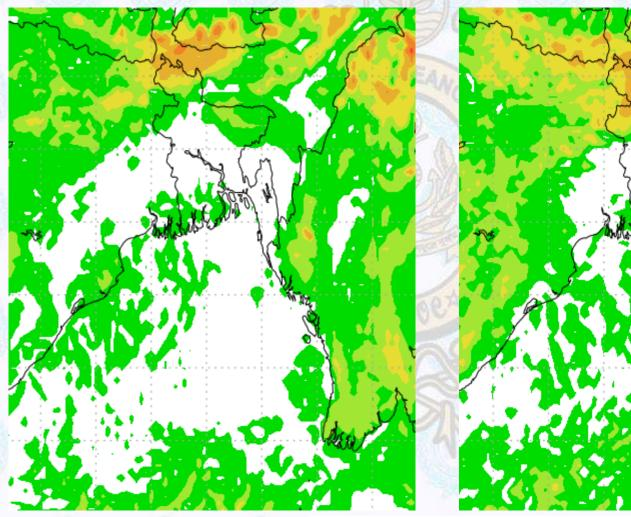
Visibility at Sea Forecast – 30 to 31 Aug 2022

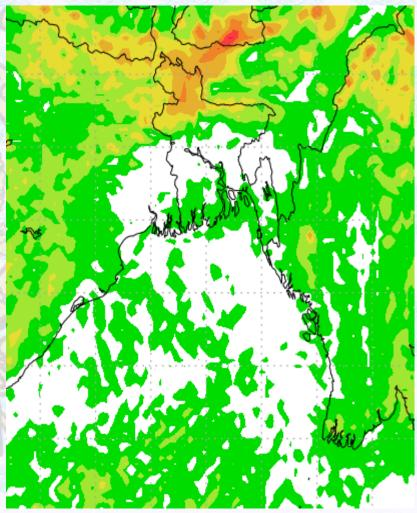




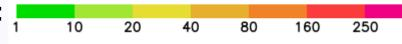
Precipitation







Precipitation Scale (mm):



Tidal Information

A STATE OF THE STA		COX'S E	BAZAR		HIRAN POINT			
	Time	Height		Time	Height		Time	Height
	0226	5.19		0005	3.61		0615	0.90
30 Aug 2022	0854	0.69		0637	0.99		1207	3.32
	1436	5.35	T SHI	1224	3.70	F 40	1835	0.82
	2116	0.61	13/19	1857	0.94	8	***	***
	Time	Height		Time	Height		Time	Height
	0257	5.19	P.O.	0039	3.57	5	0029	3.28
31 Aug 2022	0928	0.71	12/	0709	1.01	7	0647	0.95
	1509	5.24	3/64	1256	3.58		1236	3.25
	2149	0.62	AND.	1927	0.98		1905	0.85
	Time	Height		Time	Height		Time	Height
	0332	5.13		0115	3.49	- of	0102	3.25
01 Sep 2022	1005	0.79	W	0744	1.07		0722	1.04
	1549	5.04		1333	3.40		1309	3.15
	2225	0.72	- 19	2000	1.06		1937	0.94